

# **Clean Rivers Project** Northeast Boundary Tunnel

**Tunnel Forum Meeting** 

# **WELCOME NEIGHBORS!**

**dc** clean RIVERS PROIECT

April 11, 2019

DCWATER.COM

# Welcome!



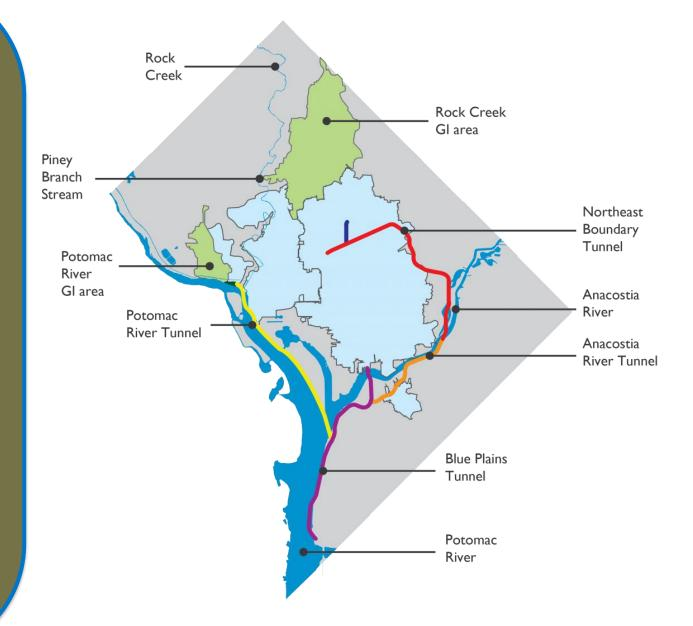
A



# **Tunnel Success**

DC Water opened the first 7-mile segment of the Anacostia River Tunnel system in March 2018. This massive structure stores combined sewage during rain events, keeping sewage from overflowing to the river.

- From March through December 31, 2018, the tunnel prevented 4.57 billion gallons of sewage, and nearly 900 tons of trash, solids and debris, from entering the Anacostia River.
- The Northeast Boundary Tunnel will add approximately 90 million gallons of storage when it is placed into service in 2023.





# Agenda

- Welcome
- **NEBT Outreach and Tunnel Forum Member Recruitment**
- **Responses to March 14<sup>th</sup> Tunnel Forum Concerns**
- **Bryant Street Alternative Parking Area**
- **Construction Sites Schedules** 
  - First Street NW Pumping Station
  - Florida Avenue NW
  - R Street NW
- Local Business Partnership with North Capitol Main Street
- Questions



Note: Return your comment sheets to the front desk.

# **Responses to March 14<sup>th</sup> Tunnel Forum Concerns**

|                  | CONCERN   | RESPONS  |
|------------------|---|--|
|                  | Uber like or shuttle service between Bryant Street APA and residents' homes.  | Uber service between the Bryant Street A approved for residents who have registered  |
|                  | Does NEBT traffic study consider the expansion of Howard University housing and other local development and future parking needs?                   | The 2016 study took into consideration Ho Since that time new plans have gone forw   |
|                  | Reaching ALL affected community stakeholders in our outreach efforts.   | We will prepare mailings to residents near   |
|                  | Temporary suspension of street cleaning during construction.  | This was arranged during the First Street with the Tunnel Forum to temporarily susp construction.                                |
|                  | Closure of 3 <sup>rd</sup> Street NW: lack of access to the alleyway behind their homes, as well as lack of access to the alleyway for trash pickup | DPW will use a small truck allowing them   |
|                  | Traffic calming measures: signal timing, calm alley speeding<br>Increased traffic on side streets as traffic is rerouted due to street<br>closures. | We will monitor traffic and speeds in the n calming measures include speed humps, lanes to lower speeds. We can also work        |
|                  | Detailed summary of local road closures and durations.  | The construction site updates will detail th<br>closures and parking restrictions along wit                                      |
|                  | Notification timing   | The construction site updates provide wor 2019 along with anticipated dates that wo  |
| <b>dc</b> ∢clean | Coordination with DC Health for vector control  | Robust vector control is already required f<br>Upon feedback from Tunnel Forum Memb<br>that range can be extended with the assis |
| PROJECT          | Media Outreach Plan   | The Commuter Outreach Plan includes ra<br>listeners and readers to the project websit<br>information.                            |

#### ISE

APA and eligible addresses is red for the APA.

Howard University plans at that time. ward.

ar the construction site areas.

t Tunnel construction. We will work spend street cleaning during

n to back out of the alley.

neighborhood. Possible traffic , speed trailers and narrowing of with MPD for enforcement.

the travel restrictions, including road vith the durations.

ork sequence as a y look ahead for ork will begin.

for to be implemented by SIH. bers and working with the ANCs istance of the Dept of Health.

radio advertising that directs site hotline for more project

# **Tunnel Forum Recruitment**

| Construction Site                      | Representative | Alternate |
|--|----------------|-----------|
| First Street Pumping<br>Station        |                |           |
| T Street                               |                |           |
| Florida Avenue                         |                |           |
| R Street                               |                |           |
| Bloomingdale Civic<br>Association      |                |           |
| Advisory Neighborhood<br>Commissioners |                |           |
| Local Blogs                            |                |           |

**Tunnel Forums** are reoccurring, collaborative meetings to share information about the project, gather community input, and collectively resolve issues while building relationships.

#### **Participants Drive Solutions!**

#### Get Involved to:

- Learn about what is happening
- Ask questions
- Provide feedback
- Get results!

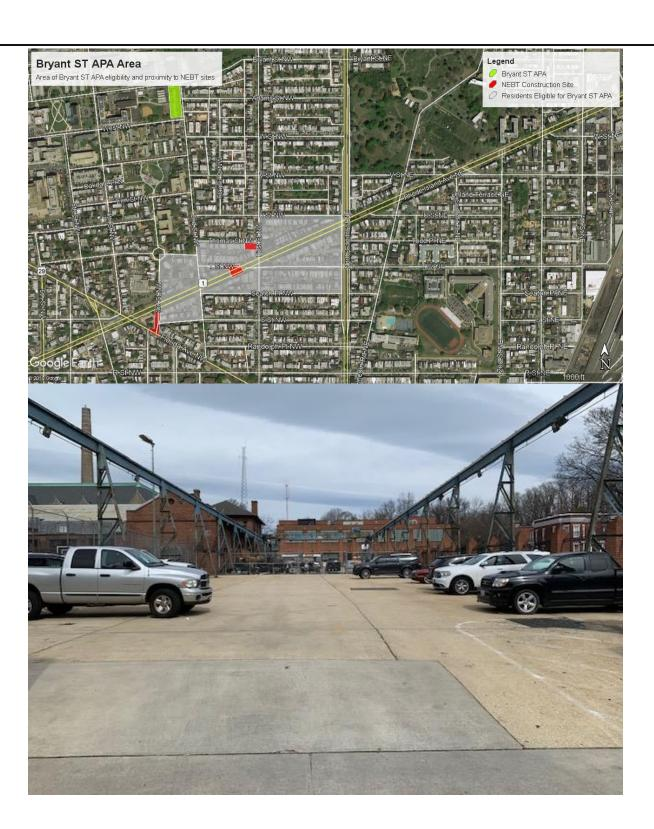
#### Sign up today to be a member!



**Contact Us:** NEBT Outreach Team: Hadiah Jordan, dccleanrivers@dcwater.com Northeast Boundary Tunnel Project: dcwater.com/NEBT 24/7 NEBT Hotline: 1-800-988-6151

# Update on Bryant Street Alternative Parking Area (APA)

- Security guards posted at the APA
- Uber service has been approved for residents with parking permits to move between the APA and their registered address.



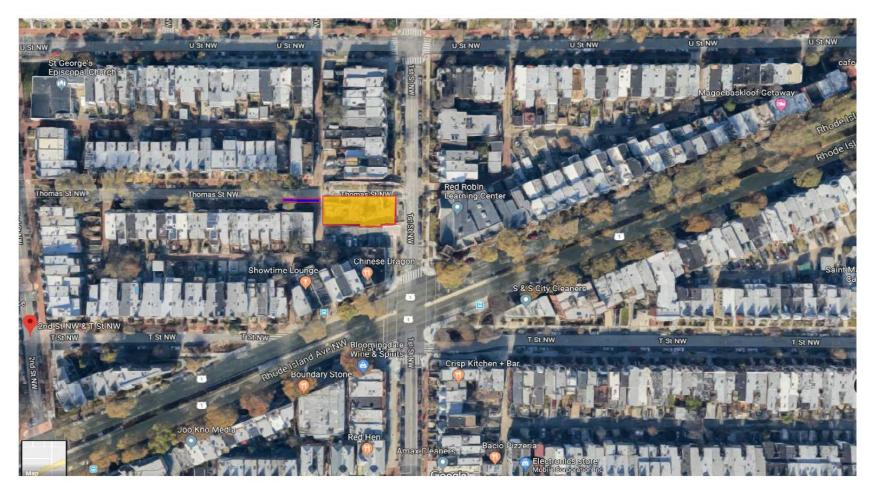


# First Street NW Pumping Station Construction Site Construction Site Work Sequencing Overview

## APRIL 2019 – DECEMBER 2019

- Mobilization on Site/Site Preparation
- Install Geotechnical and Monitoring Instrumentation
- Median Removal
- Jet Grout / Ground Improvement

|              | PUMP STATION – FIRST STREET |
|--------------|-----------------------------|
| MOT PHASE:   | Phase 1.A - Mobilization    |
| DURATION:    | Approximately 5 weeks       |
| MAIN IMPACT: | Pedestrian Detour           |





All construction dates are approximate and could change.



7

# First Street NW Pumping Station Construction Site **Rhode Island Avenue NW Median Removal**

Phase 1: The contractor will remove the median on Rhode Island Avenue NW between 2nd Street NW and First Street NW to prepare for detours and lane shifts. Expected begin date, 4/17/19. Duration—2.5 weeks.

## **Travel and Parking Restrictions**:

Traffic on Rhode Island Avenue will be reduced from three lanes to two lanes and 24-hour parking restrictions will be in place:

- The Eastbound side of Rhode Island Avenue NW between 3rd Street NW and First Street NW.
- The Westbound side of Rhode Island Avenue NW

between North Capitol Street NW and 2nd Street NW.

|              | PUMP STATION – FIRST STREET  |
|--------------|--|
| MOT PHASE:   | Phase 1.B – Median and Tree Removal West Boundary                      |
| DURATION:    | Approximately 2 weeks  |
| MAIN IMPACT: | One Lane Closure in Rhode Island AV NW East Boundary and West Boundary |





All construction dates are approximate and could change.

#### WORK ZONE PARKING RESTRICTION CHANNELIZING DEVICES

# First Street NW Pumping Station Construction Site Rhode Island Avenue NW Median Removal

Phase 2: The contractor will remove the median along Rhode Island Avenue NW between First Street NW and North Capitol Street. Expected begin date, beginning of May 2019. *Duration*—2.5 *weeks*.

### **Travel and Parking Restrictions:**

Traffic on Rhode Island Avenue will be reduced from three lanes to two lanes and 24-hour parking restrictions will be in place:

- The Eastbound side of Rhode Island Avenue NW between 2nd Street NW and North Capitol Street NW.
- The Westbound side of Rhode Island Avenue NW between North Capitol Street NW and First Street NW.

dcoclean RIVERS PROJECT

All construction dates are approximate and could change.

|              | PUMP STATION – FIRST STREET  |
|--------------|--|
| MOT PHASE:   | Phase 1.C – Median and Tree Removal East Boundary                      |
| DURATION:    | Approximately 2 weeks  |
| MAIN IMPACT: | One Lane Closure in Rhode Island AV NW East Boundary and West Boundary |





# **First Street NW Pumping Station Construction Site Tree Replanting Plan**

When NEBT construction is complete, the medians will be restored and new trees will be planted.

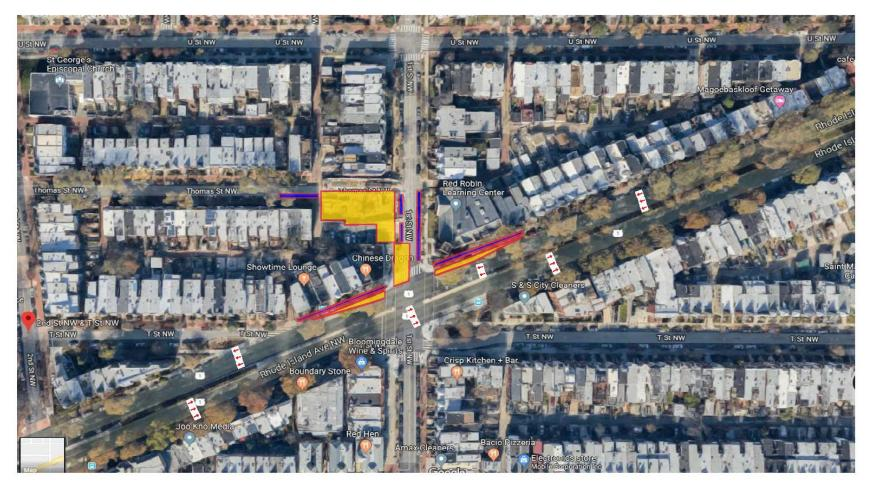






# First Street NW Pumping Station Construction Site **Jet Grout Installation**

|              | PUMP STATION – FIRST STREET                                     |
|--------------|---|
| MOT PHASE:   | Phase 2 – Preparation for Jet Grouting                          |
| DURATION:    | Approximately 3 weeks   |
| MAIN IMPACT: | Restriction Northbound Traffic in 1st Street and Traffic Detour |



Jet grouting is a construction method for ground improvement or soil stabilization. Work is expected to begin in May 2019. *Duration—3 weeks*.

### **Travel Restrictions:**

Street NW.

#### **24-Hour Parking Restrictions:**

of Rhode Island Avenue NW near the be restricted on First Street NW between NW.



All construction dates are approximate and could change.



## Northbound traffic will be closed on First Street between Rhode Island Avenue and Thomas

Parking will be restricted on the westbound side intersection of First Street NW. Parking will also Thomas Street NW and Rhode Island Avenue

# **First Street NW Pumping Station Construction Site Jet Grouting**

The contractor will install jet grout columns at the intersection of First Street NW and Rhode Island Avenue NW. We will update you when Phase 3 work is expected to begin. *Duration—6 weeks*.

#### **Travel and Parking Restrictions:**

- Rhode Island Avenue NW between 2nd Street NW and North Capitol Street will be reduced to two lanes of traffic in each direction.
- 24-Hour parking restrictions will be in place on the eastbound and westbound sides of Rhode Island Avenue NW between North Capitol Street and 2nd Street NW.

| MOT PHASE:     Phase 3 – Jet Grouting in CSA6 and CSA3       DURATION:     Approximately 6 weeks                                  |              | PUMP STATION – FIRST STREET  |
|---|--------------|--|
|   | MOT PHASE:   | Phase 3 – Jet Grouting in CSA6 and CSA3  |
|   | DURATION:    | Approximately 6 weeks  |
| MAIN IMPACT: Reduction of Lanes in both direction along Rhode Island Ave. Restriction Along 1 <sup>st</sup> Street and Traffic De | MAIN IMPACT: | Reduction of Lanes in both direction along Rhode Island Ave. Restriction Along $1^{st}$ Street and Traffic Definition of Lanes in both direction along Rhode Island Ave. |





All construction dates are approximate and could change.





# First Street NW Pumping Station Construction Site **Monitoring Noise and Vibration**

- 24-hour noise and vibration meter continuously uploads data to our server for review
- The noise and vibration specialist checks meter regularly
- Meters are programmed with an alarm that when triggered, the specialist and others on the team, receive a notification
- Determine if alternative construction methods or additional mitigation is required based on meter readings
- A portable meter is available if a resident informs us of excessive noise or vibration impacts







# Florida Avenue Construction Site Construction Site Work Sequencing Overview

## **APRIL 2019 – AUGUST 2019**

- Utility Location
- Mobilization on Site
- Remove portions of Florida Avenue sidewalk
- Install Secant Piles for Shaft and Near Surface Structures





All construction dates are approximate and could change.

# **Florida Avenue Construction Site Utility Location**

|              | FLORIDA AVENUE  |
|--------------|---|
| MOT PHASE:   | Field Survey Phase 3  |
| DURATION:    | Approximately 2.5 weeks   |
| MAIN IMPACT: | One lane closure in 3 <sup>rd</sup> Street between Rhode Island Av. and Florida Av. |





east side of 3rd Street NW between Avenue NW. Duration—2.5 weeks.

#### **Travel Restrictions:**

with one lane closed and the sidewalks will remain open to pedestrians.



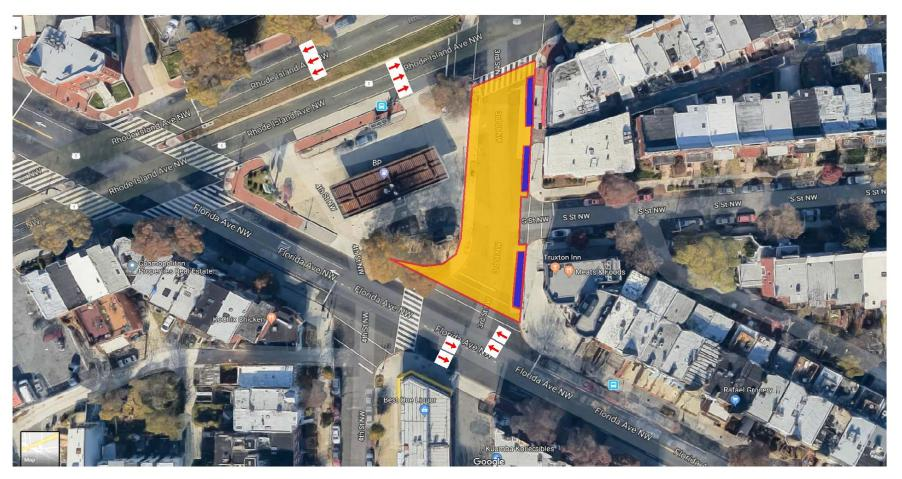
# Utility location work is located on the Rhode Island Avenue NW and Florida

3rd Street will remain open to traffic

# Florida Avenue NW Construction Site **3<sup>rd</sup> Street NW Mobilization**

### Mobilization Work is expected to begin in April 2019.

| FLORIDA AVENUE |  |  |
|----------------|--|--|
| MOT PHASE:     | Phase 1 - Mobilization   |  |
| DURATION:      | Approximately 5 weeks  |  |
| MAIN IMPACT:   | 3 <sup>rd</sup> Street Closed between Rhode Island Av. and Florida Av. |  |



### **Travel Restrictions:**

- Duration—Until end of 2022.
- and Florida Avenue NW.
- to traffic from 2nd Street NW only.
- will remain open.

#### Trash Pickup:

DPW will use a narrow truck to pick up trash and will reverse to exit the alley between Rhode Island Avenue NW and S Street NW.



All construction dates are approximate and could change.

Mobilizing the construction staging area requires closing the 1700 block of 3rd Street NW in both directions between Rhode Island Avenue NW

The 200 block of S Street NW will be accessible

The alley between the 200 blocks of Rhode Island Avenue NW and S Street NW will be closed at the 3rd Street entrance. The alley entrances from 2nd Street NW and S Street NW

## Florida Avenue NW Construction Site **Remove Portions of Sidewalk on Florida Avenue**

#### Sidewalk Work is expected to begin in late April 2019.

|              | FLORIDA AVENUE   |                     |
|--------------|--|---------------------|
| MOT PHASE:   | Phase 2.A – Florida Avenue Sidewalk Removal  | WORK ZONE           |
| DURATION:    | Approximately 2 weeks  | PARKING RESTRICTION |
| MAIN IMPACT: | 3 <sup>rd</sup> Street Closed between Rhode Island Av. and Florida Av. and Iane closed in Flor Av. Eastbound   | CHANNELIZING DEVICE |
|              | Phodesiand Avenue Phodesiand A |                     |
|              | Phode leaded Are MM BB  | S ST NW S ST NW     |
|              | Competitor<br>Properties Real Estate:::  |                     |
|              | Best One Liquer<br>Floridg Ave AVE<br>Best One Liquer<br>Floridg Ave   | Rafael Crocery      |

A portion of the sidewalk on Florida Avenue near 4<sup>th</sup> Street NW will be removed to provide space for lane shifts. *Duration— approximately 2* weeks.

## **Travel Restrictions:**

- One eastbound lane will be closed
- 3<sup>rd</sup> Street will be closed to traffic. on Florida Avenue.



All construction dates are approximate and could change.

# Florida Avenue NW Construction Site **Install Drop Shaft Secant Piles**

#### Secant Pile Work is expected to begin in May 2019.

|              | FLORIDA AVENUE   |
|--------------|--|
| MOT PHASE:   | Phase 3 – Drop Shaft Secant Piles  |
| DURATION:    | Approximately 9 weeks  |
| MAIN IMPACT: | One lane closure in $3^{\rm rd}$ Street between Rhode Island Av. and Florida Av. |



9 weeks.

**WORK ZONE** 

PARKING RESTRICTION

CHANNELIZING DEVICES

**Travel Restrictions:** 3<sup>rd</sup> Street will be closed to traffic.



All construction dates are approximate and could change.

## Installation of secant piles work will take place on 3rd Street NW between Rhode Island Avenue NW and Florida Avenue NW. *Duration—approximately*

# Florida Avenue NW Construction Site **Install Drop Shaft Secant Piles**

#### Secant Pile Work is expected to begin in July 2019.

| FLORIDA AVENUE |  |
|----------------|--|
| MOT PHASE:     | Phase 4 – Secant Piles for Near Surface Structures   |
| DURATION:      | Approximately 6 weeks  |
| MAIN IMPACT:   | 3rd Street Closed between Rhode Island Av. and Florida Av. and 2 lanes in Florida Av. Westbound Closed |



weeks.

## **Travel Restrictions**: 3<sup>rd</sup> Street will be closed to

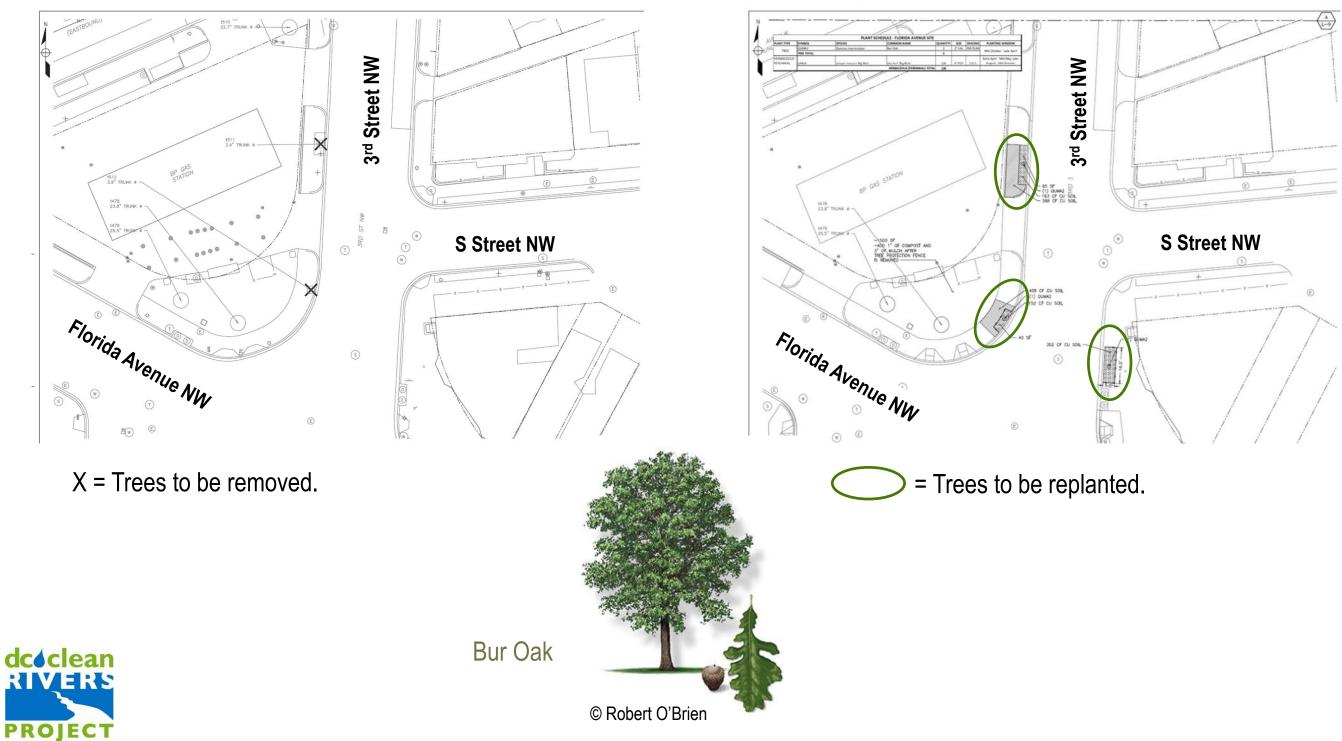
- traffic.



## Installation of secant piles work will extend onto Florida Avenue NW. Duration—approximately 6

One lane in each direction will be open on Florida Avenue.

## **Florida Avenue NW Construction Site Tree Removal and Replanting Plan**



# **R Street NW Construction Site** Construction Site Work Sequencing Overview

## **R Street NW**

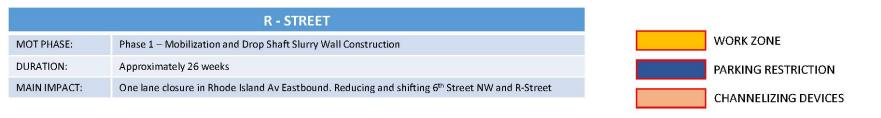
- Completed Utility Relocation
- MAY 2019 DECEMBER 2019
  - Mobilization at Cooper Gordon Park
  - Install Slurry Walls for R Street Drop Shaft Support of Excavation
  - Permeation Grouting
- JANUARY 2020 JUNE 2020
  - Near Surface Structures, Shoring
  - Shaft Excavation
  - Install Concrete Final Line to Shaft
  - Remove Tunnel Boring Machine from Shaft



R Street NW Construction Site



# R Street NW Construction Site Cooper Gordon Park Mobilization







Mobilization in the park includes setting up a fenced area around the perimeter of Cooper Gordon Park, removing park trees and park features, and setting up the site for construction. *Duration approximately 26 weeks.* 

### **Travel Restrictions:**

- One eastbound lane Avenue NW.
- 6<sup>th</sup> Street NW betwee and R Street NW:
  - Southbound will be reduced to one lane.
  - Northbound will be two lanes, including a dedicated right turn lane.
- 600-block of R Street will maintain one lane for traffic and a bicycle lane.
- Parking restrictions along R Street between Marion Street and 5<sup>th</sup> Street NW, Rhode Island Avenue NW, and on 6<sup>th</sup> Street NW.

## One eastbound lane closed on Rhode Island

### 6<sup>th</sup> Street NW between Rhode Island Avenue

# Restoration Plan



Restoration Plan and Renderings of Cooper/Gordon Park









# North Capitol Main Street Partnership

| Service                               | Description   |
|---------------------------------------|---|
| Business Impact Mitigation Assistance | <ul> <li>Construction Impact Mitigation Plan</li> <li>Wayfinding Signage and Beautification</li> <li>Needs Assistance and Health Check</li> </ul> |
| Economic Vitality                     | <ul> <li>Web, Social Media, and Mobil Delive</li> <li>Marketing and Branding</li> <li>Negotiation Assistance</li> </ul>                           |
| Design                                | <ul><li>Storefront Enhancement</li><li>Storefront Signage</li></ul>   |

North Capitol Main Street Contact Information 202-588-5340 northcapitoldc.com



# ion Plan k ery





A.A.

