

# Northeast Boundary Tunnel Project Tunnel Forum Meeting

(4th Street, NE and Rhode Island Avenue, NE)

Thursday, October 3, 2019
Inspired Teaching Demonstration School
200 Douglas Street NE



# **Agenda**

- Neighborhood Traffic and Pedestrian Improvements Matt Wolniak, Traffic Engineer
- Review of Safety and Security Measures Shane Yaganisawa, Project Director
- What's Next Construction Look Ahead Shane Yaganisawa, Project Director
- 4. Questions, Comments & Answers



### **Anacostia River Tunnel System Performance to Date**

Month	Rainfall, (in)	Volume Captured by Tunnel (MG)	Measured Overflow (MG)	Total (captured + OF)	% captured
March 20 -31, 2018	1.48	20	0	20	100%
April 2018	3.59	249	10	259	96.0%
May 2018	8.73	860	13	873	98.5%
June 2018	5.21	265	47	311	85.0%
July 2018	9.73	679	260	939	72.3%
August 2018	5.19	334	14	349	95.9%
September 2018	9.73	784	116	900	87.1%
October 2018	3.06	164	0	164	100%
November 2018	7.57	777	5	782	99.3%
December 2018	5.82	468	100	568	82.3%
January 2019	3.30	259	0	259	100%
February 2019	3.52	74	0	74	100%
March 2019	4.00	337	46	384	87.9%
April 2019	2.24	77	0.1	77	99.9%
May 2019	5.36	311	1	312	99.7%
June 2019	4.27	134	0.1	134	100.0%
July 2019	6.49	339	77	416	81.4%
August 2019	2.10	183	18	201	91.1%
Total	91.39	6312	709	7022	90%

- Over 6.3 <u>billion</u> gallons captured to date
- Over 2,500 tons of trash, debris, and other solids captured
- Exceeding predicted capture rate (90%>80%)
- First year in operation was the wettest year on record for the District of Columbia







# **Neighborhood Map**





# **Neighborhood Traffic and Pedestrian Safety Improvements and Action Items Update**


- Pedestrian Safety Improvements and Recommendations
  - 3<sup>rd</sup> Street, NE adding signing to increase visibility (DDOT review)
  - 4<sup>th</sup> Street, NE adding sign
- Improvements for the left turn from Rhode Island Avenue, NE, eastbound to Lincoln Road will be implemented soon.
- Coordination is taking place between the multiple other construction projects for traffic control plans.
- DDOT has received plans for repairing the signing at Lincoln Road and V Street, NE
- Signal timing adjustments have taken place.





### Review of Safety and Security Measures at 4th Street, NE

- Security detail stationed at the construction site.
  - Cameras are in place to monitor the Site and record activities.
  - Lighting is placed around the perimeter of the site facing outward.
  - Security personnel are in place to patrol the construction site.
  - Metropolitan Police Department (MPD) patrols public spaces.
  - If you witness an Emergency, call
     911 immediately.





### What's Next Construction Look Ahead (4th Street, NE Site)

- Saturday Work Activity
- Jet Grout for Near Surface Structures
- Shaft Excavation (Horizontal Freeze Pipes)
- Median Removal
- Adit (Vertical Freeze Pipes)
- Concrete Liner for Shaft



### 4<sup>th</sup> Street, NE – Median Removal **Traffic Impact**

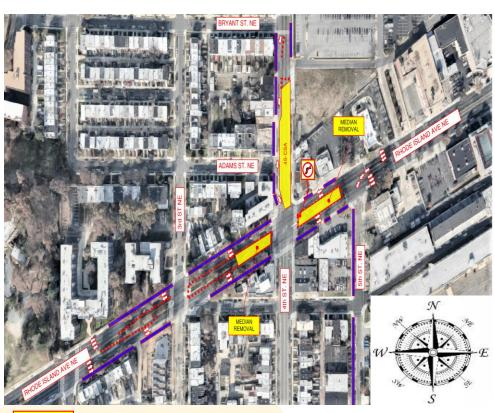
#### Construction Dates Are Approximate

#### IMPACTS:

- Loss of 1 lane of travel on Rhode Island Avenue NE westbound from McDonald's to the 4<sup>th</sup> Street construction site.
- Travel restriction lifted once past the site.

#### DATES/DURATION:

Now until mid-October 2019





CONSTRUCTION WORK ZONE



PARKING RESTRICTIONS



MAINTENANCE OF TRAFFIC DEVICES (Cones, Jersey Barrier, etc..)



NO LEFT TURN SIGN



# 4<sup>th</sup> Street, NE – Adit (Vertical Freeze Pipes) Traffic Impact

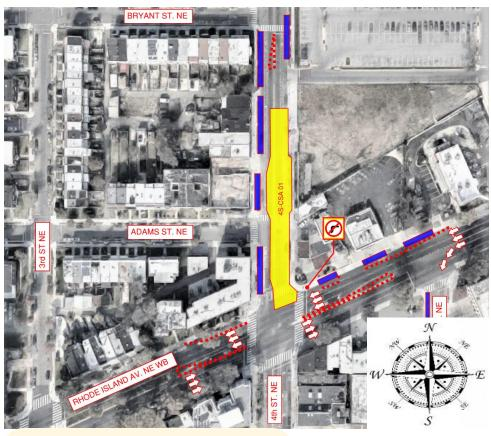
Construction Dates Are Approximate

#### **IMPACTS**:

- ALL Lanes are shifted on Rhode Island Avenue NE.
- 3-lanes in each direction.
- Travel restriction lifted once past the site.

#### **DATES/DURATION:**

October 2019 – January 2020





CONSTRUCTION WORK ZONE



PARKING RESTRICTIONS

MAINTENANCE OF TRAFFIC DEVICES (Cones, Jersey Barrier, etc..)



NO LEFT TURN SIGN



### 4<sup>th</sup> Street, NE – Adit (Vertical Freeze Pipes) Pedestrian Impact

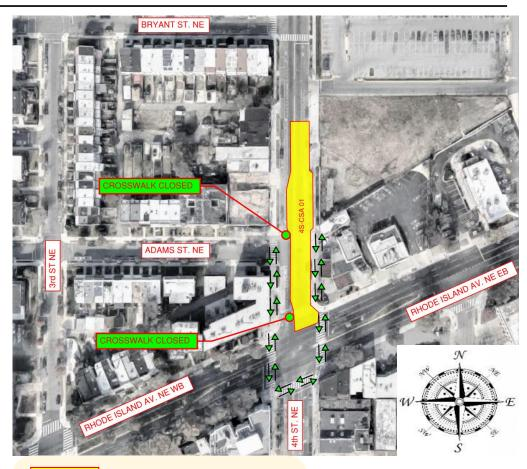
Construction Dates Are Approximate

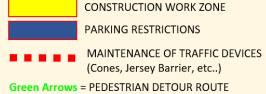
#### **IMPACTS**:

- Loss of crosswalk.
- Crosswalk across 4<sup>th</sup> Street at Rhode Island Avenue NE, -- closed to pedestrians.
- Use caution when crossing and obey all pedestrian detour signs
- Flaggers on site.

#### **DATES/DURATION:**

Now until January 2020







# What's Next Construction Look Ahead (Rhode Island Avenue, NE Site)

Adit (Vertical Freeze Pipes)



# Rhode Island Avenue, NE – Adit (Jet Grouting) Traffic Impact

Construction Dates Are Approximate

#### IMPACTS:

- Three lanes of traffic in both directions along Rhode Island Avenue, NE.
- Parking restrictions in place on Rhode Island Avenue between Reed Street and the WMATA bridge.

MAINTENANCE OF TRAFFIC DEVICES

(Cones, Jersey Barrier, etc..)

#### **DATES/DURATION:**

 September 2019 – October 23, 2019; and then again on December 2019 – February 2020





# Rhode Island Avenue, NE – Jet Grouting Traffic Impact

Construction Dates Are Approximate

#### IMPACTS:

- Two lanes of traffic in both directions along Rhode Island Avenue, NE.
- Parking restrictions in place between Rhode Island Avenue and Reed Street, as

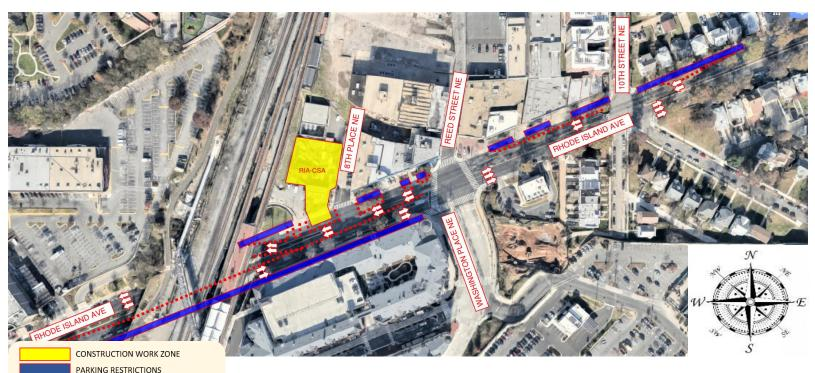
(Cones, Jersey Barrier, etc..)

#### well as the WMATA bridge

No Pedestrian Impact

#### **DATES/DURATION:**

October 23, 2019 – December 2019





## **Questions, Comments & Answers**



# Questions & Comments

Please complete the comment card provided.

#### For More Info

- **24/7 NEBT Hotline:** (800) 988-6151
- Email: dccleanrivers@dcwater.com
  - Website: dcwater.com/NEBT

